


# EuroSDR project Digital Camera Calibration

### Michael Cramer


michael.cramer@ifp.uni-stuttgart.de

Presentation of project proposal

103<sup>rd</sup> EuroSDR Science and Steering Committee Meetings München, Germany, October 15 - 17, 2003







# Universität Stuttgart

### System architectures

#	Sensor	Geometry		Sensor head		Image recording	
		Line	Frame	Single	Multi	Synchr.	Syntop.
1	ADS 40	Х		X		X	
2	DMC		X		X	X	
3	UltraCam		Х		Х		X
4	DSS		Х	Х		Х	
5	HRSC-A	Х		Х		Х	
6	DIMAC		Х	Х	Х	Х	
7	IGN		Х	Х	Х	Х	



# Network "Digital camera calibration" Motivation from EuroSDR steering committee

- Initiative to investigate future of digital camera calibration driven by following facts
  - availability and growing use of digital camera in production environment
  - no equivalent procedure available compared to standard analogue camera calibration protocol
  - knowledge deficit on users side & national mapping agencies
- Core network established by EuroSDR steering committee
  - core network
    - I. Colomina, E. Gülch, R. Kuittinen, H. Ziemann, M. Cramer
  - initiation of first meeting during Phowo 2003
  - incorporate of camera producers from first project stage
- Focus on
  - technical background of calibration procedures for digital cameras
  - not to go into legal aspects



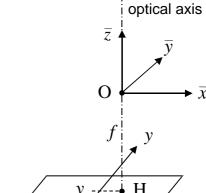
# Camera calibration Manual of photogrammetry

- Camera calibration is the process whereby the geometric aspects of an individual mapping camera are determined.
- It is performed in the order that the photo obtained with the camera is used to produce accurate maps, to allow measurements, whereby ground distances or elevations can be obtained and to make orthophotos.
- It is possible to perform calibration to some order on any camera, but the cameras used to obtain the most accurate geometric data are specially designed for that purpose.
- Calibration assumes, that the thing being calibrated is stable between calibrations.
- Calibrated values and their accuracy are reported in a camera calibration certificate with tables and graphs.



# Camera calibration Interior orientation parameters

- IO of camera refers to perspective geometry of camera
- Parameters
  - calibrated focal length
  - position of principal point in image plane
  - geometric distortion characteristics of lens system, i.e.
    - radial distortions
    - tangential distortions
  - different models for additional parameters
    - physical models
    - mathematical models, i.e.
      - polynomials
      - orthogonal polynomials



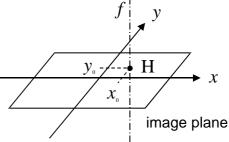
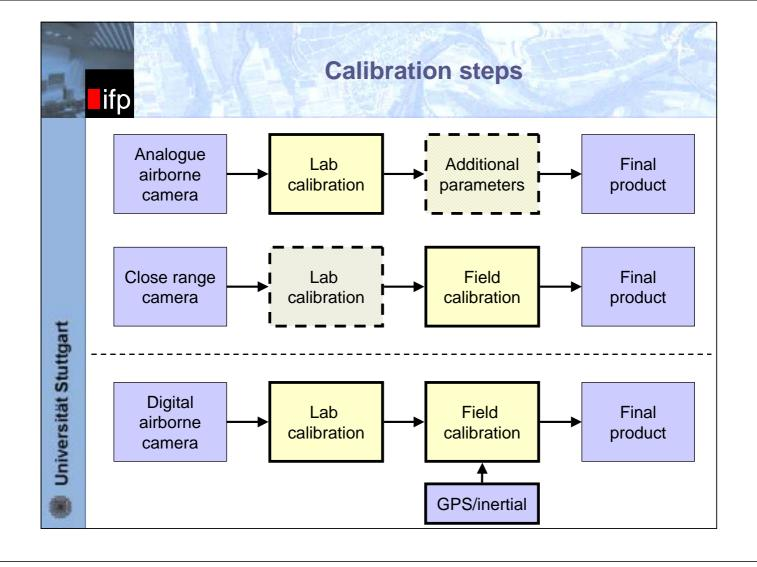


image coordinate system





#### **Initial meeting Phowo 2003** Addressed organizations ifp # Organization Camera system (concept) 1 Leica Geosystems **ADS 40** (line) companies 2 **ZI-Imaging DMC** (frame, multi-head) Private Vexcel 3 UltraCam (frame, multi-head) Applanix / Emerge DSS 4 (frame) Universität Stuttgart 5 **DIMAC** Cicade / Aerophoto (frame) Academic sector 6 Ohio State University **AIMS** (frame) 7 ETH Zurich **TLS** (line) 8 **IGN IGN** (frame)



### Initial meeting Phowo 2003 Attendees

#	Organization	Participants
1	Leica Geosystems	P. Fricker, S. Walker
2	ZI-Imaging	C. Dörstel, M. Madani
3	Applanix / Emerge	M. Mostafa
4	ORIMA	L. Hinsken
5	GIP	E. Kruck
6	Vito	C. Evaerts
7	EuroSDR	R. Kuittinen, E. Gülch, H. Ziemann
8	ifp	M. Cramer, N. Haala, R. Reulke

# ifp

Universität Stuttgart

Universität Stuttgart

# Initial meeting Phowo 2003 Agenda

- 1 Status of camera calibration
- 2 Concepts for calibration procedures
- 3 Experimental research
- 4 Miscellaneous & further activities







### Initial meeting Phowo 2003 Main results

- ▶ Lack of knowledge about calibration procedures
  - different procedures used from manufacturers
  - different system design
- ► Complete system has to be considered, no look on individual components like in traditional calibration
  - multi-sensor system installations (i.e. GPS/inertial components)
  - proposed calibration in 2 steps
    - laboratory calibration by producer
    - calibration by users/certified sites using test field calibration procedures
  - tendency to establish permanent test sites for evaluation of digital camera products (i.e. NASA Stennis test range "certification", only final result checked)
  - major goal: "fit" for job or not
- ► Test field calibration enables user to certify system calibration
  - self-calibration solution to increase flexibility
  - available calibration software mature, but training/documentation necessary
  - recommendations on calibration flight design



# Initial meeting Phowo 2003 Main results (cont'd)

- Geometric, radiometric and image quality aspects to be considered
  - geometrical aspects addressed first
  - radiometry influenced by outside world conditions, more difficult to investigate
  - facilities, type of test plates to be investigated
- Parts of calibration outside governmental agencies, but certified also
  - increase flexibility, ensure applicability in governmental projects
  - Due to speed of development in new digital cameras (avoid potential delay of adapted procedures at agencies)
  - calibration available for all types of digital sensors (i.e. sensors for high and less high accuracy requirements)
  - consistent with accepted standardization procedures
- Project on performance of digital versus film based cameras (H. Ziemann)
  - no mixture with current project proposal recommended
  - different objectives
  - relevant for users and camera producers



Universität Stuttgart

# Informal meeting at FHT Stuttgart Additional insight into US situation by T. Schenk

### USGS activities in camera calibration

- digital technologies considered
- calibration centres to take over present USGS tasks and digital sensor calibration
- OSU & USGS project headed by D. Merchant (formerly OSU)

### ▶ ISPRS Com. I/2 workshop in US

- close cooperation with North-American community aspired
- K. Jacobsen (IPI) will inform on EuroSDR activities



http://www.edudevweb.com/isprs/

#### Panel discussion on establishment of international test fields

- meet standard requirements
- cover variety of terrain and ground cover illumination
- available for calibration overflights by authorized organizations

